# Introduction to the New Natural Heritage MapViewer

**Tuesday February 22, 2011 1:00m to 2:00pm** 

Dial-in Number: 1-219-509-8222

Access Code: 8707152

Presented By:

Allan Cox
Systems & Services Manager





### Webinar Topics

 Overview of Land Cover Tool Set

 Overview of Land Management Tool Set



Live Demo of MapViewer











### MONTANA NATURAL HERITAGE PROGRAM

Home

Animals

Plants

Ecology

Wetlands

Publications

Data

About

Google" Custom Search

### Announcements

**NEW! Natural Heritage** Program Webinars!

### What's New

- 2010-2014 Strategic Plan
- 10 Years of SWG Grants
- Natural Heritage MapViewer
- Metland Reference Network
- Land Stewardship Maps
- New Easement Web Map
- MT Wetlands Data
- User Services Survey

### Recent Publications

- Reference Wetland Network for Assessment & Monitoring...
- The Checklist of Montana Dragonflies & Damselflies
- Aquatic Invertebrate Species of Concern...
- More Publications...

### Related Resources

- MTNHP Webinars
- Montana GIS Portal
- NatureServe Explorer
- NRCS PLANTS Database
- Avian Science Center

### Montana Natural Heritage Program

- Natural Heritage MapViewer
- Matural meritage tracker
- Animal Species of Concern Report
- Plant Species of Concern Report
- Animal Information
- Plant Information
- Ecology Information
- Wetlands Information
- Land Management Mapping
- Submit Observations
- Request Information

The Natural Heritage Program provides information on Montana's species and habitats, emphasizing those of conservation concern. The Program is operated by the University of Montana in partnership with the Montana State Library.

A Montana Species of Concern



Marsh Felwort Lomatogonium rotatum Image from the Montana Field Guide

### **Our Partners**



Montana State Library



University of Montana



Natural Resource Information System



NatureServe

We're part of a network of over 80 Natural Heritage Programs that share data through NatureServe, Find species and ecological data for North America at NatureServe Explorer.

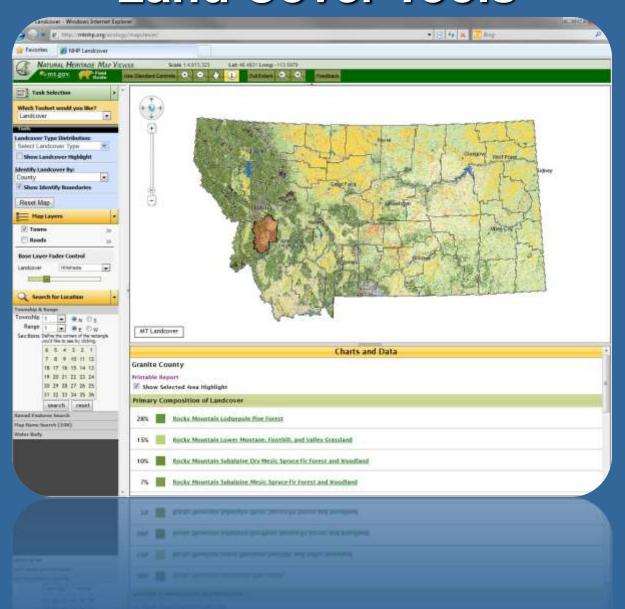


Thanks to our many other partners. Read more...

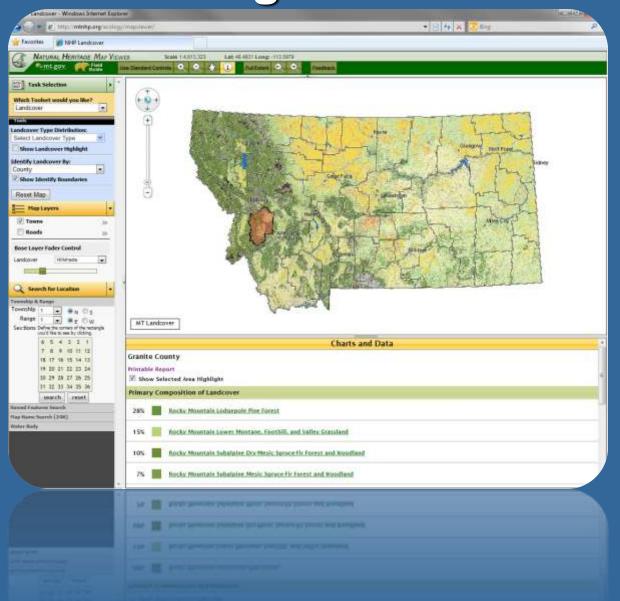




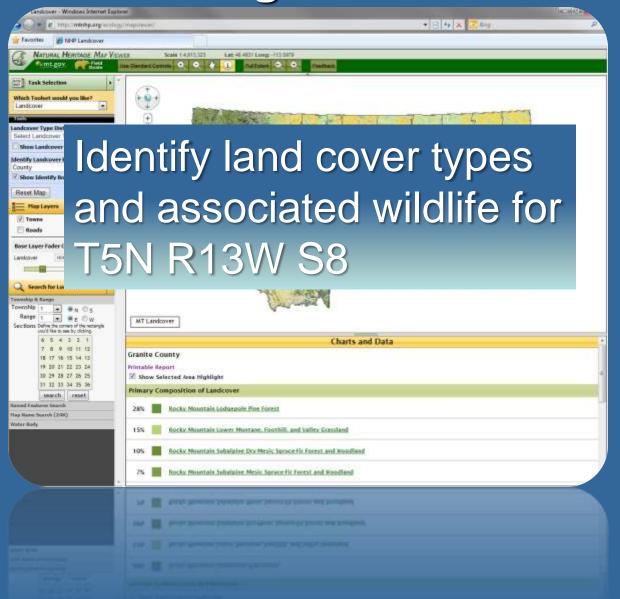
### Natural Heritage MapViewer Land Cover Tools

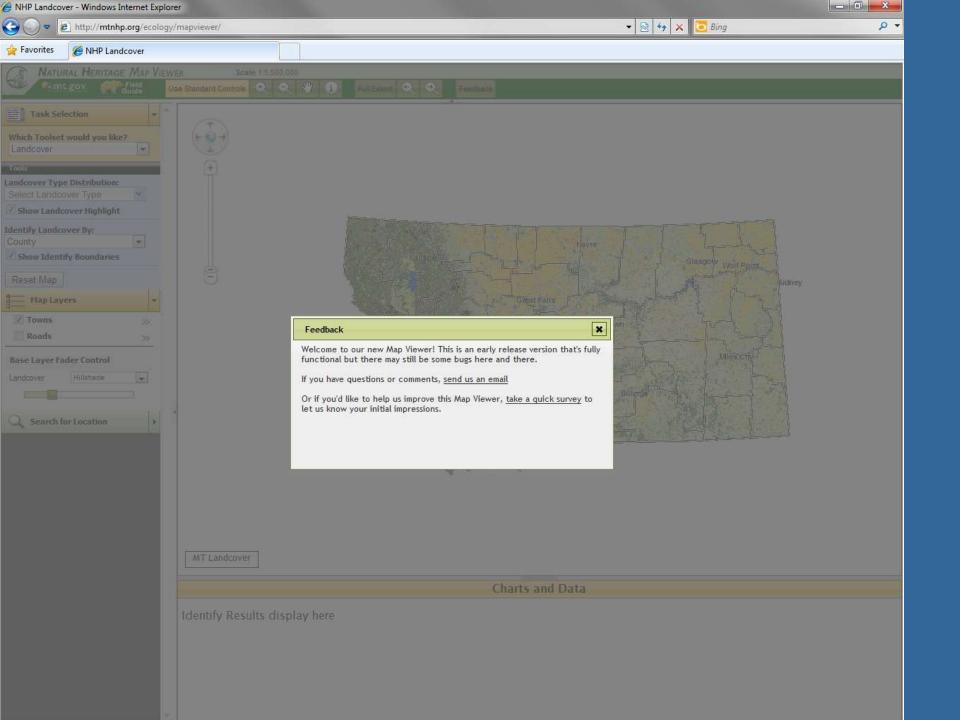


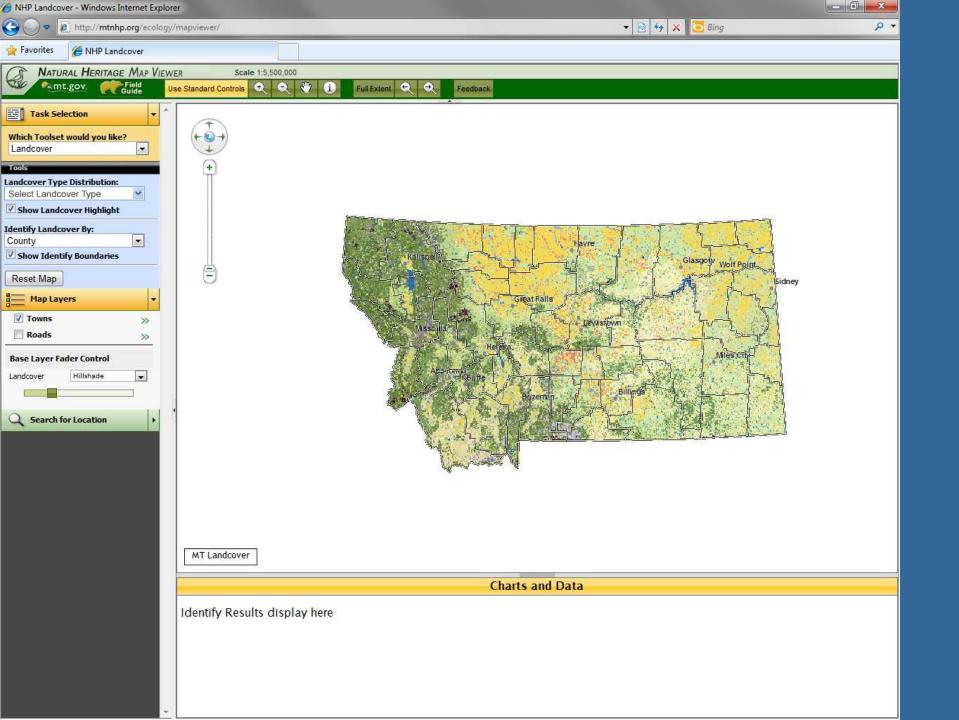
### Natural Heritage MapViewer Demo: Georgetown Lake Area

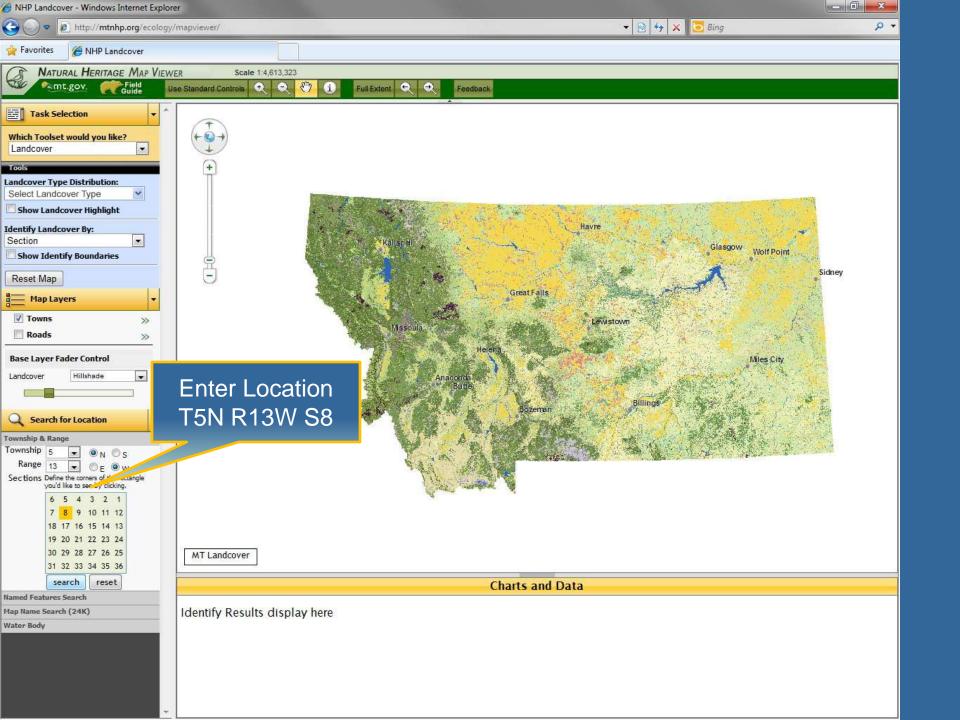


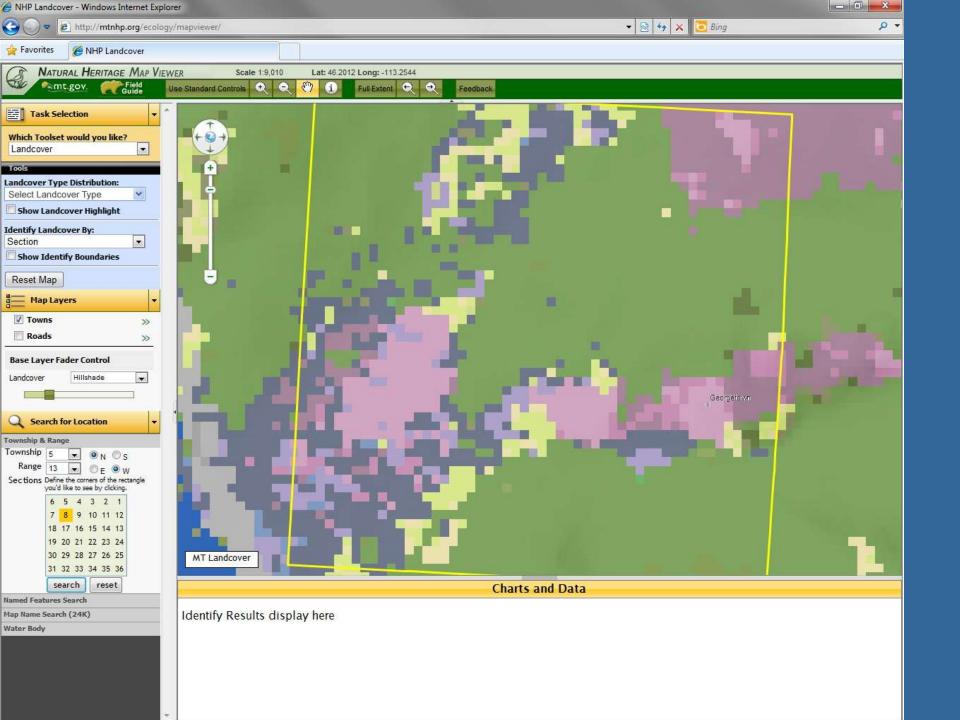
### Natural Heritage MapViewer Demo: Georgetown Lake Area

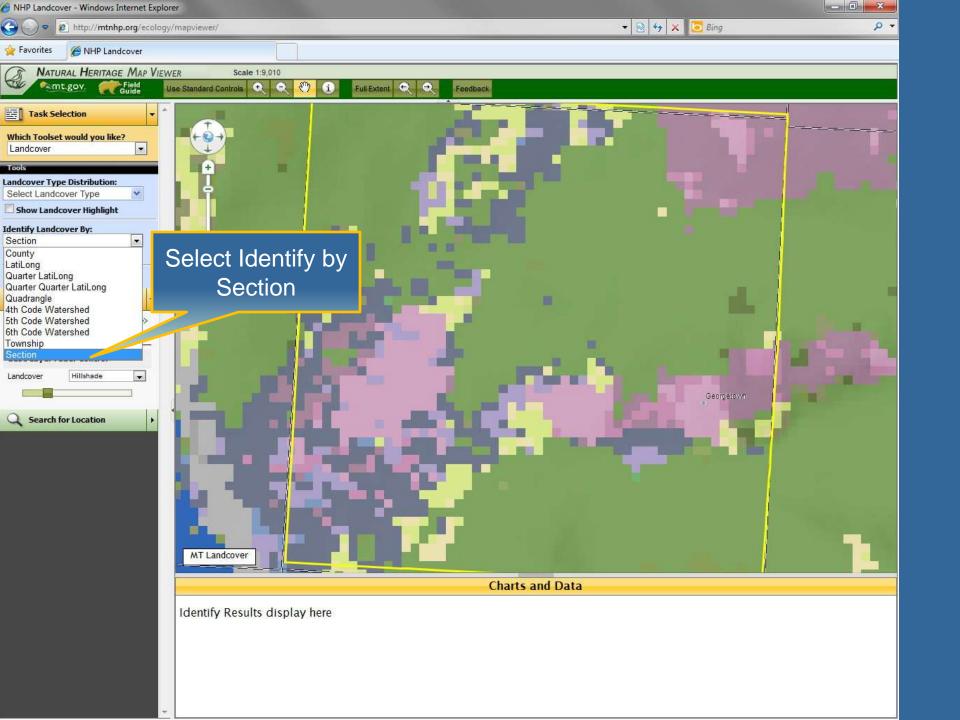


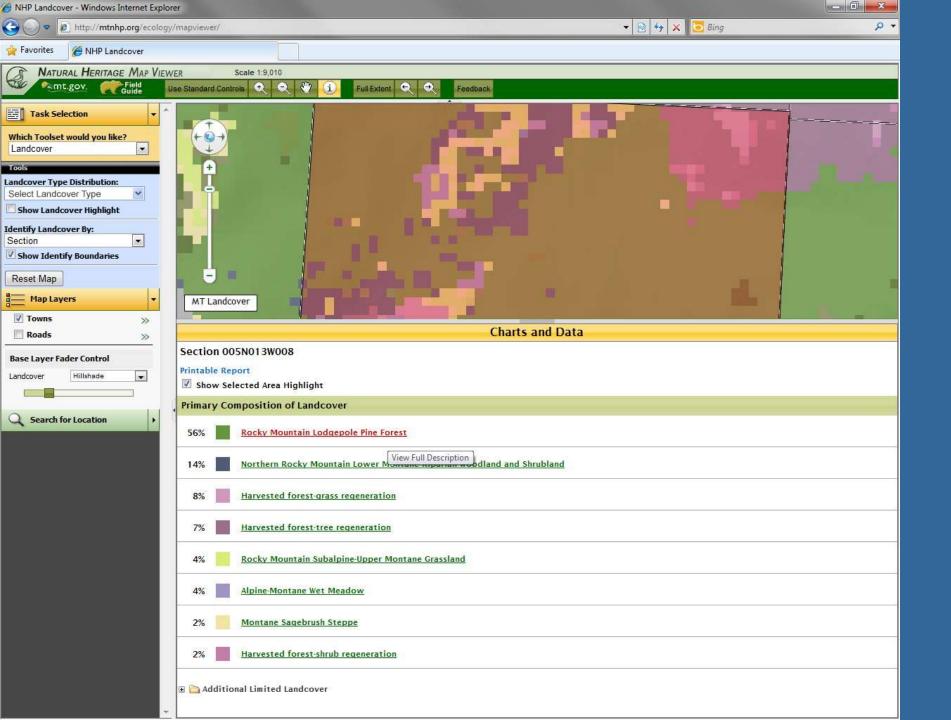


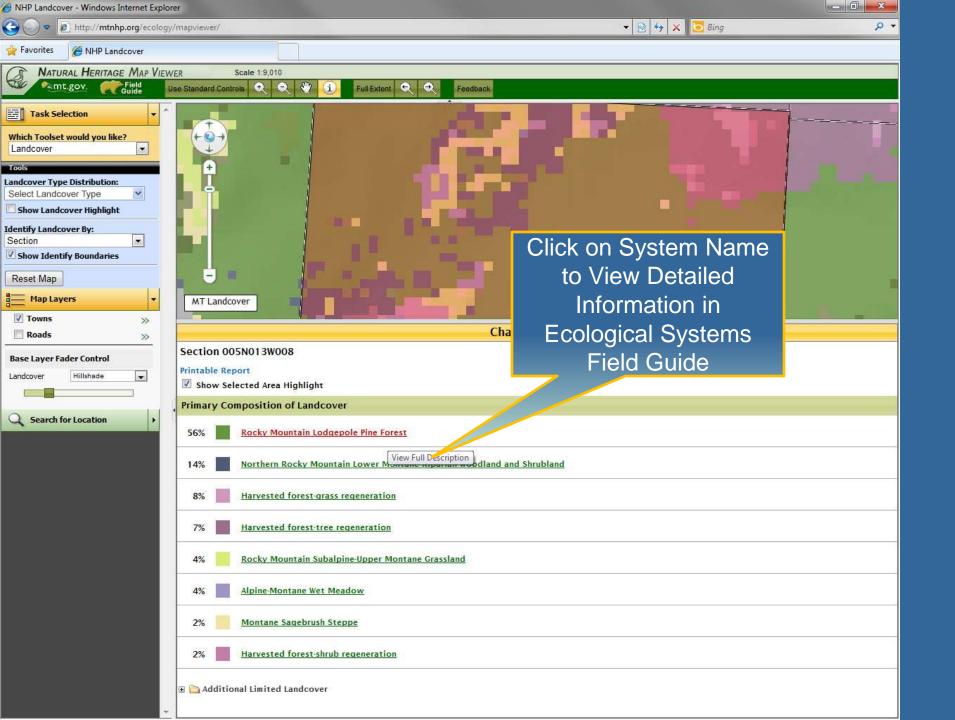


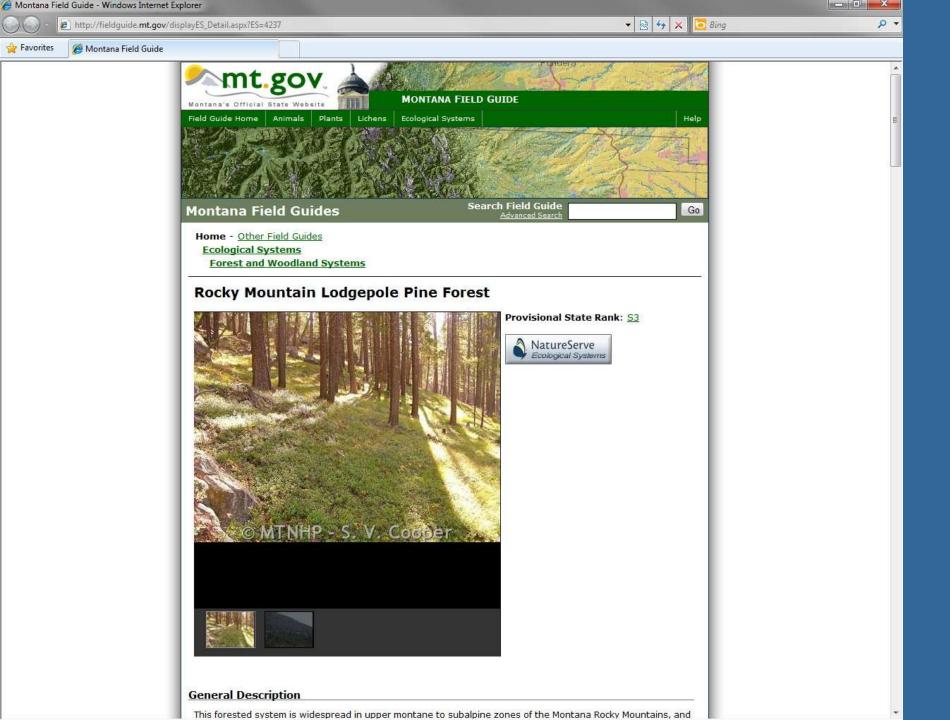


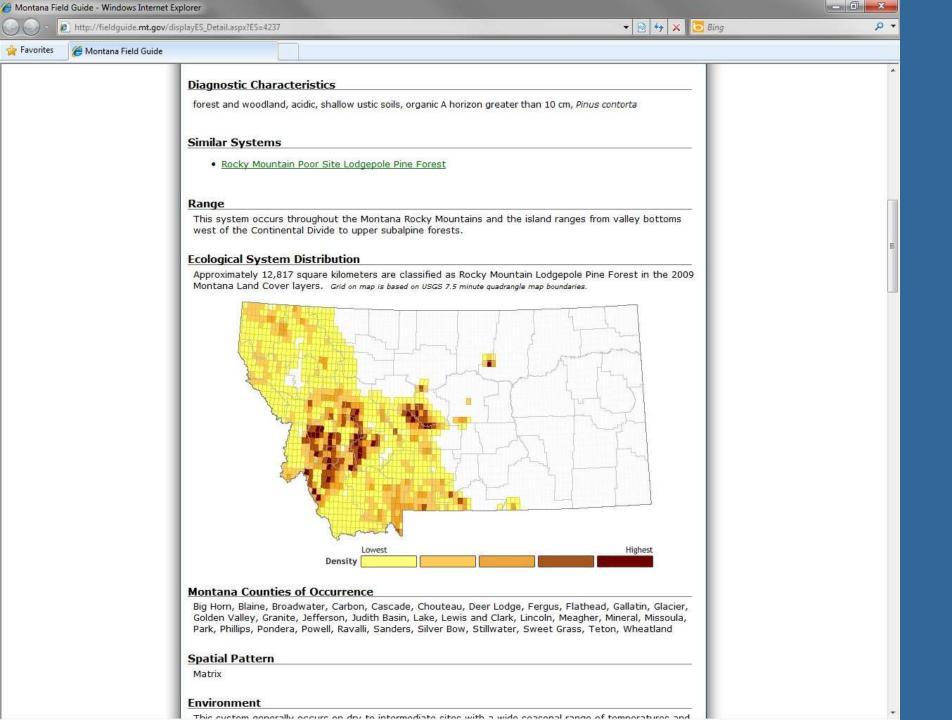


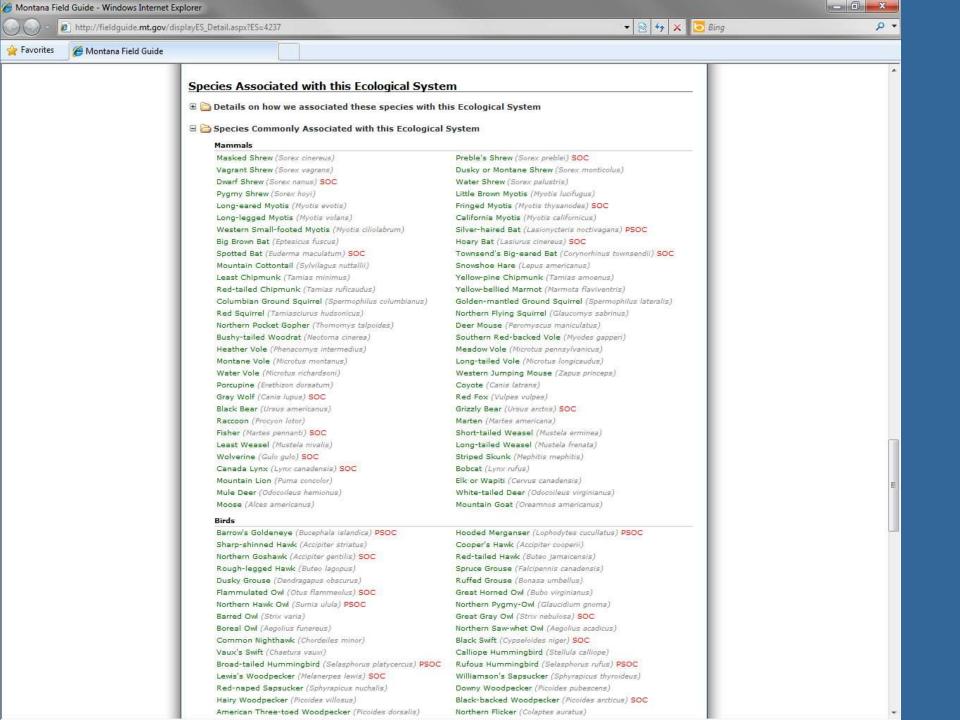


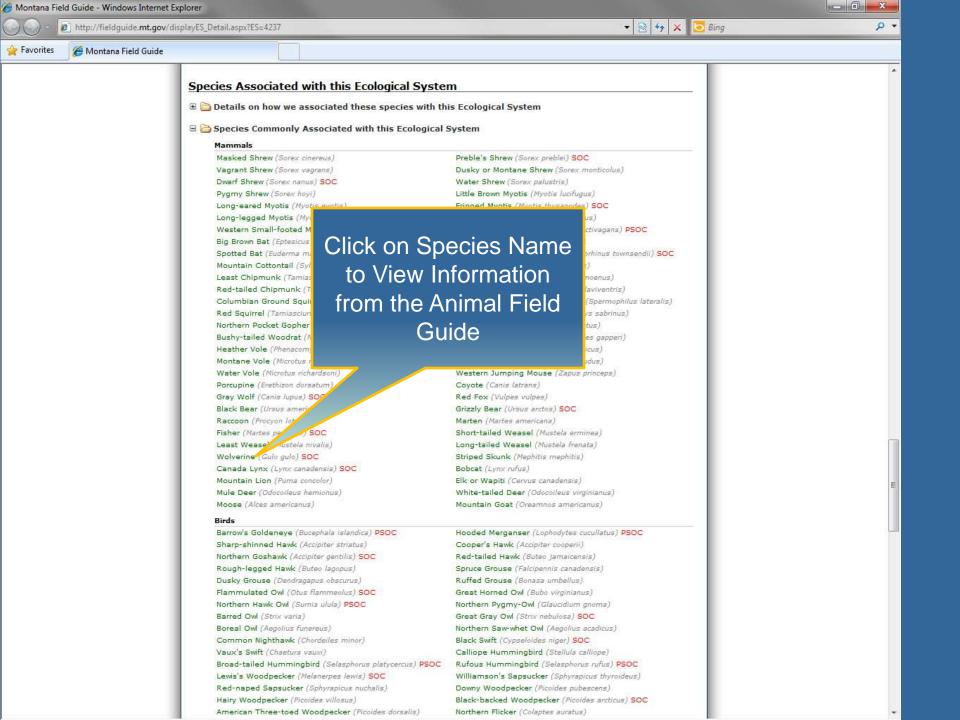


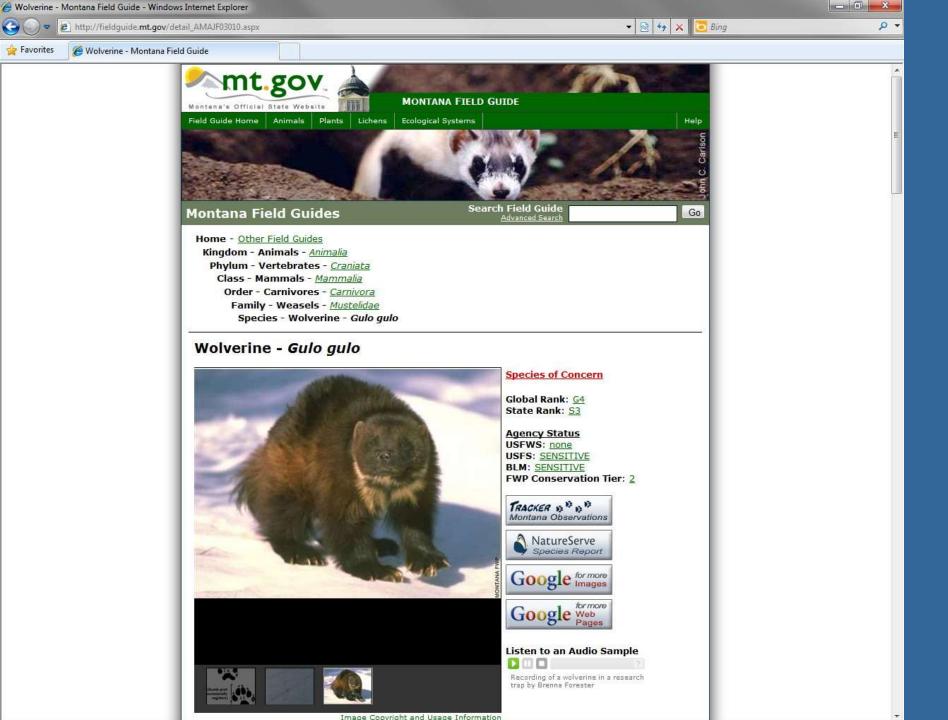


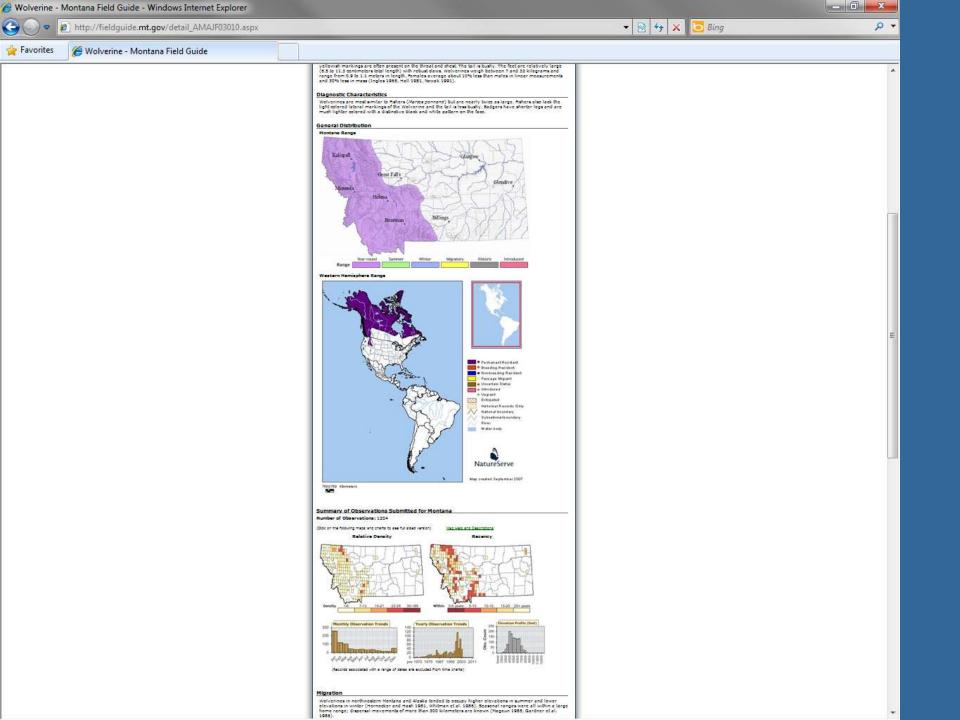


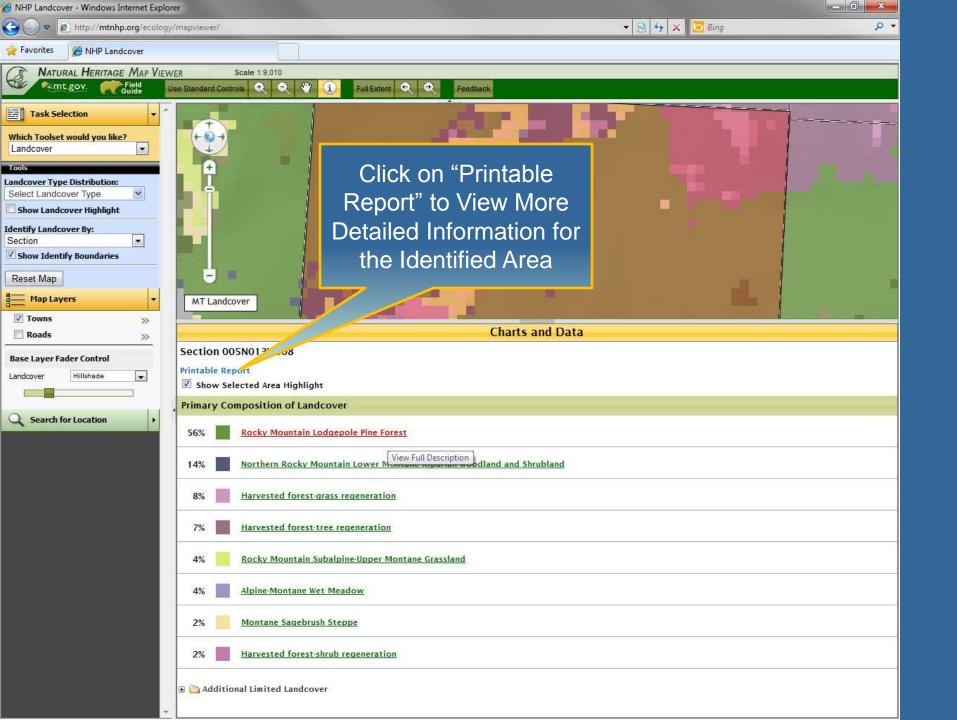


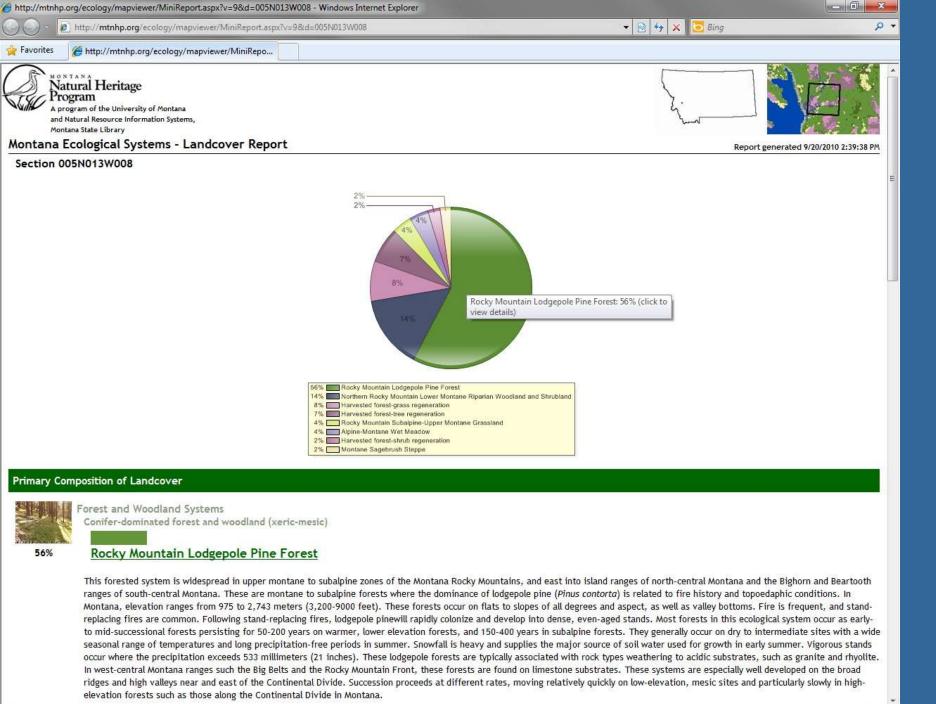






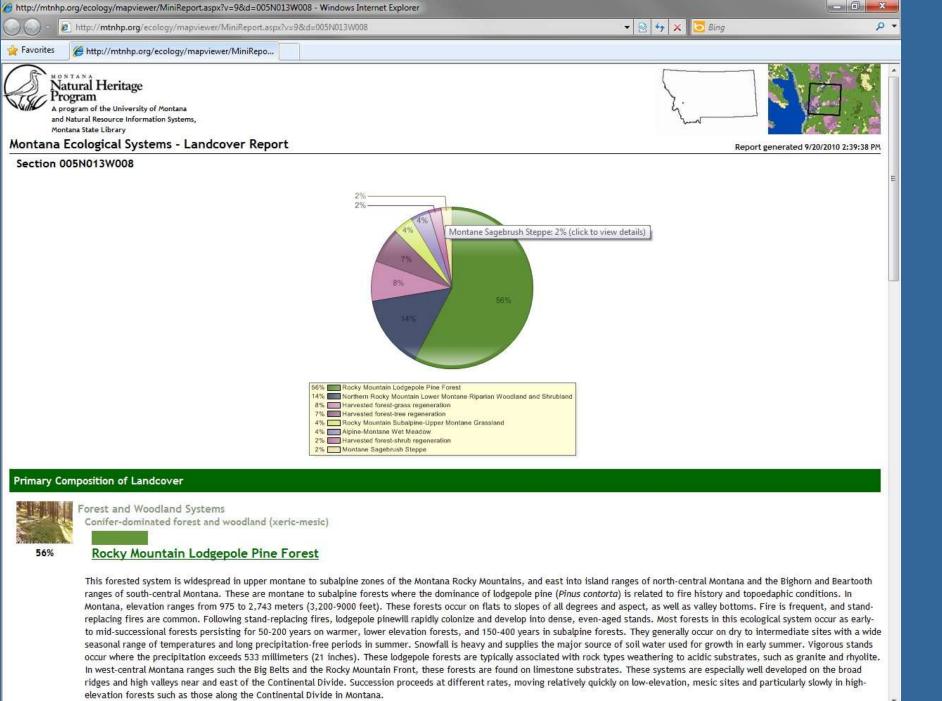






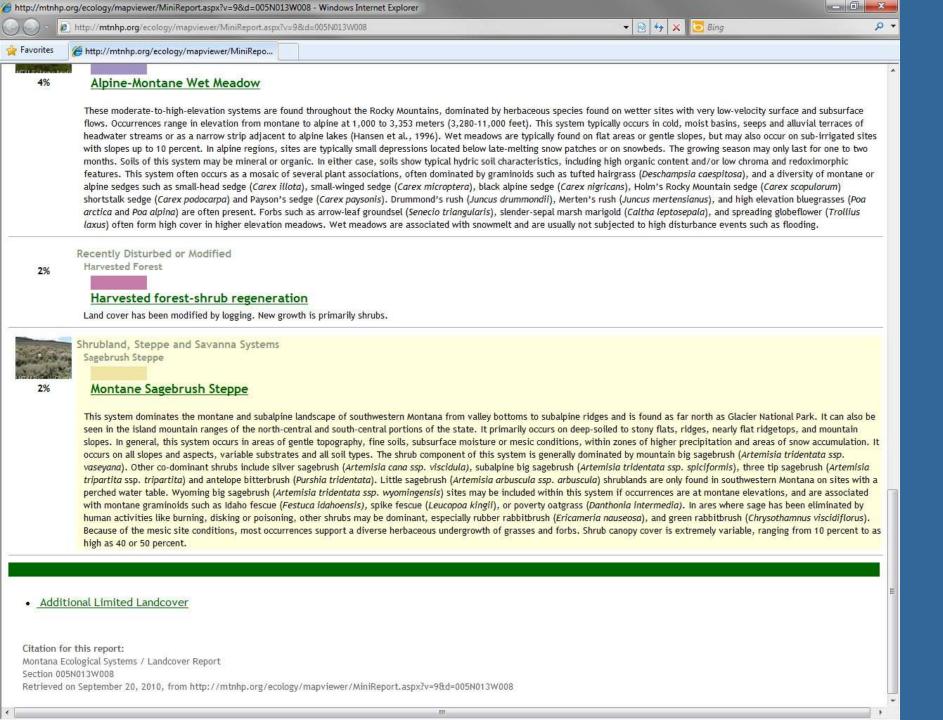
201

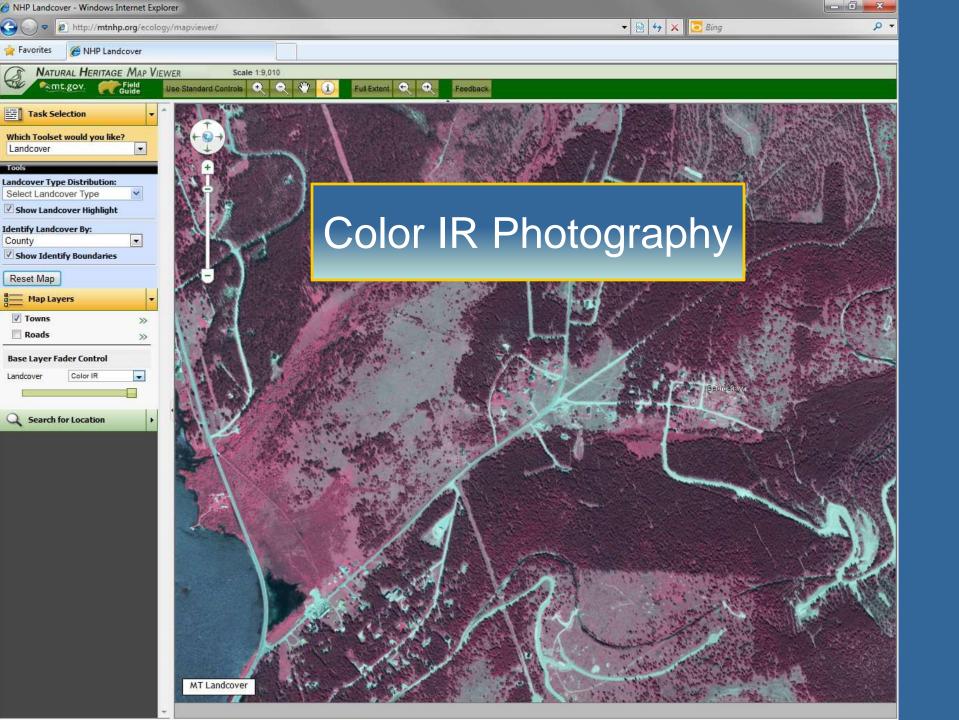
III

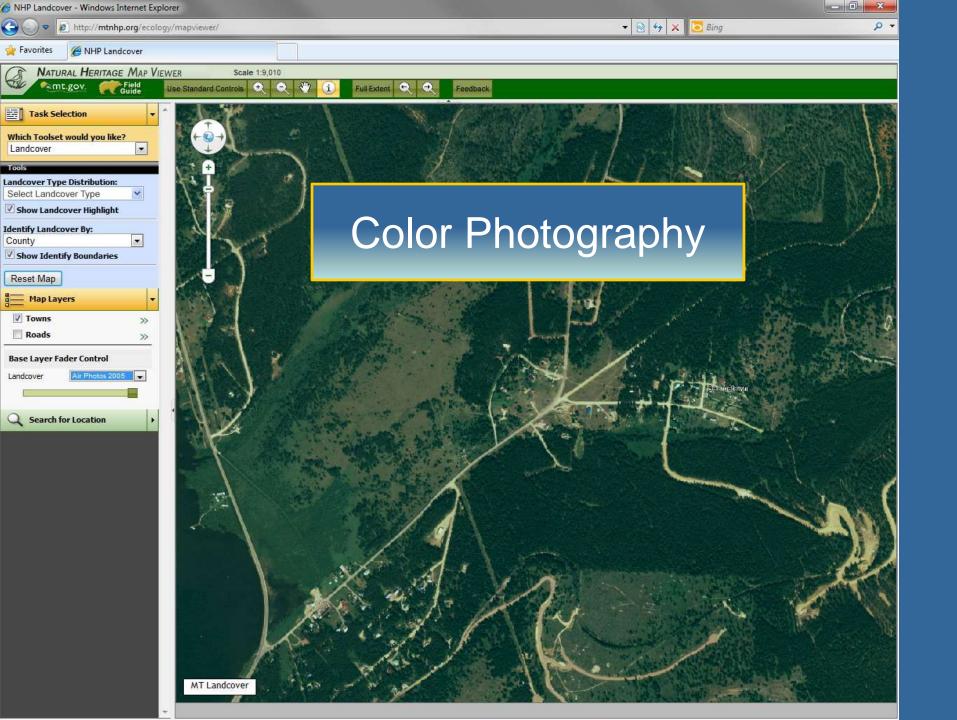


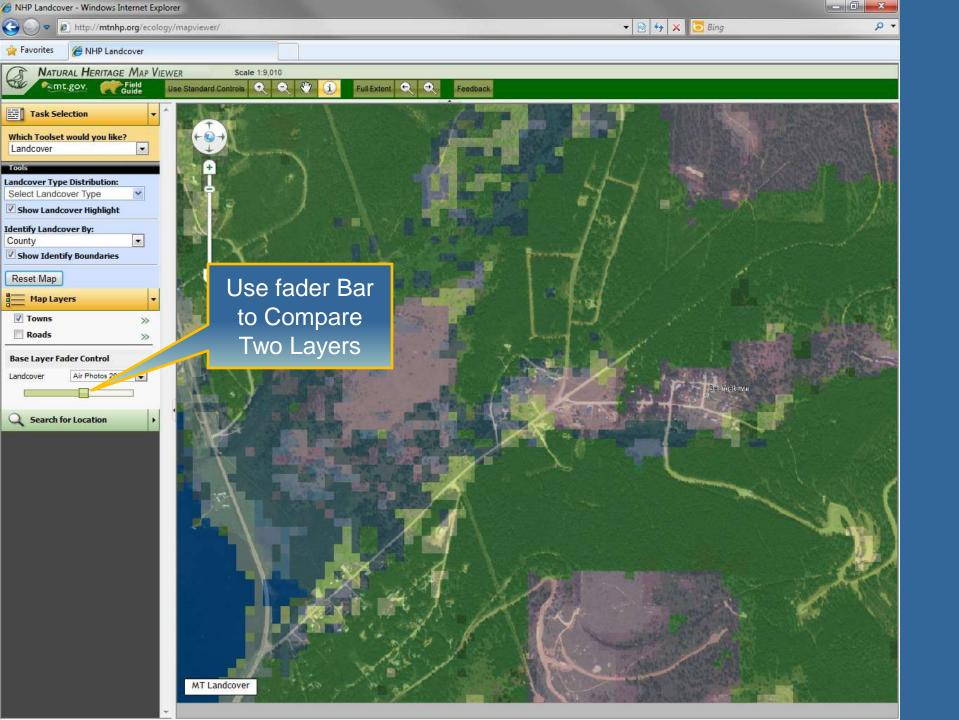
€ ...

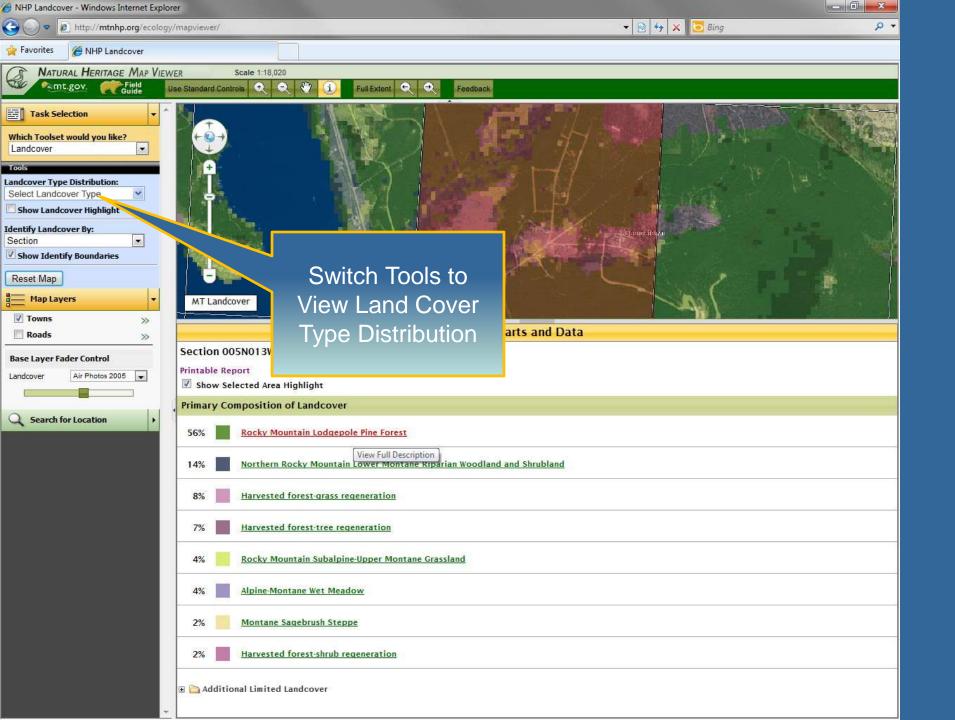
III

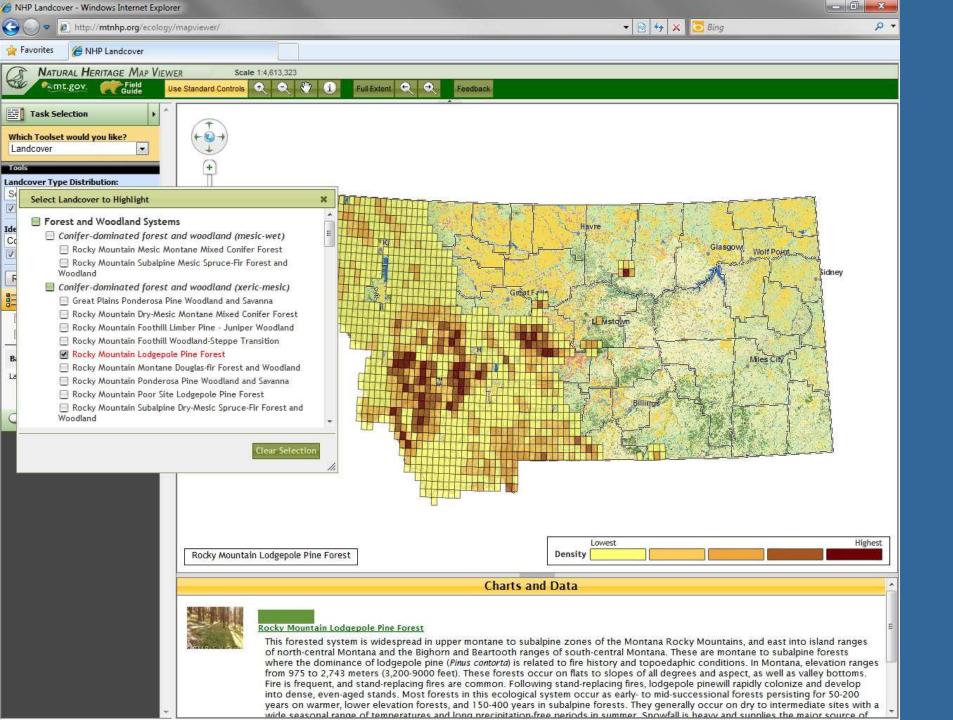


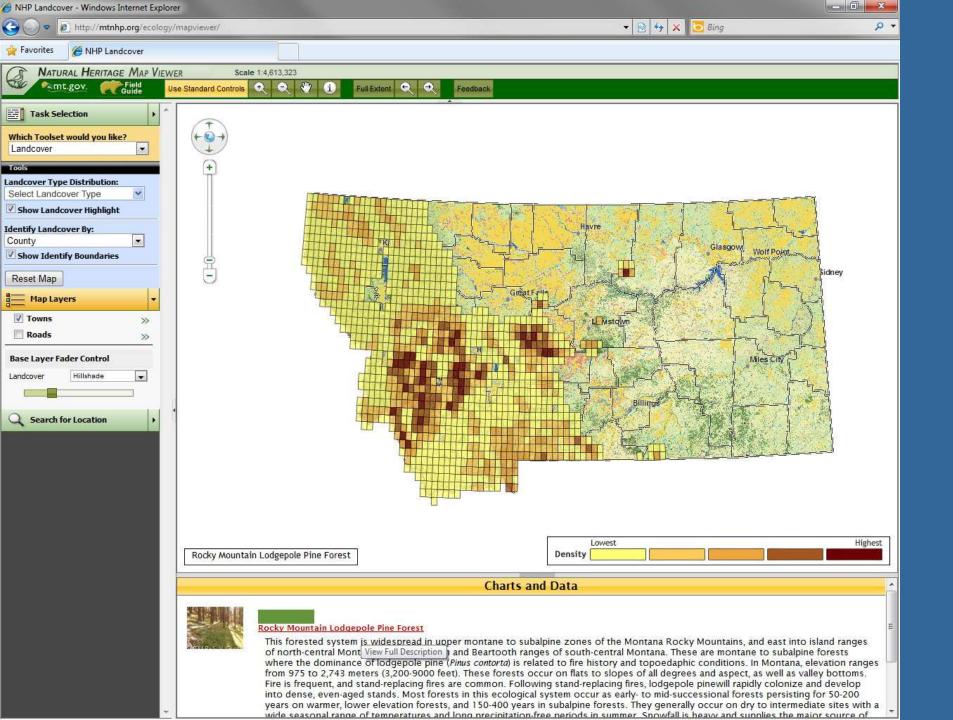










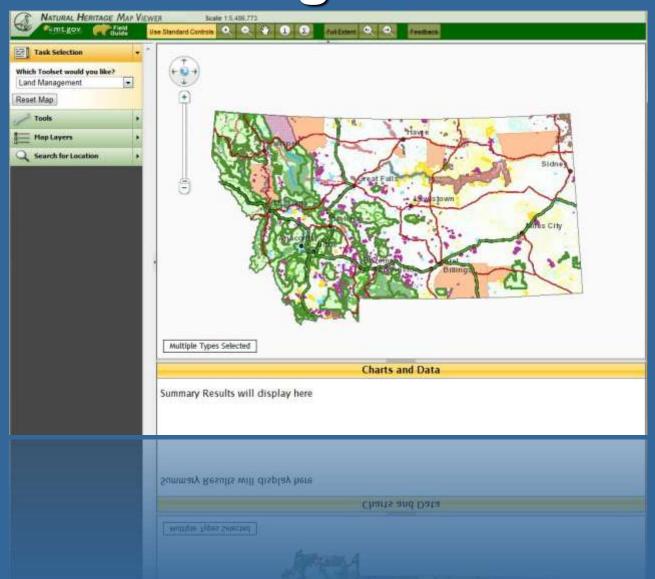


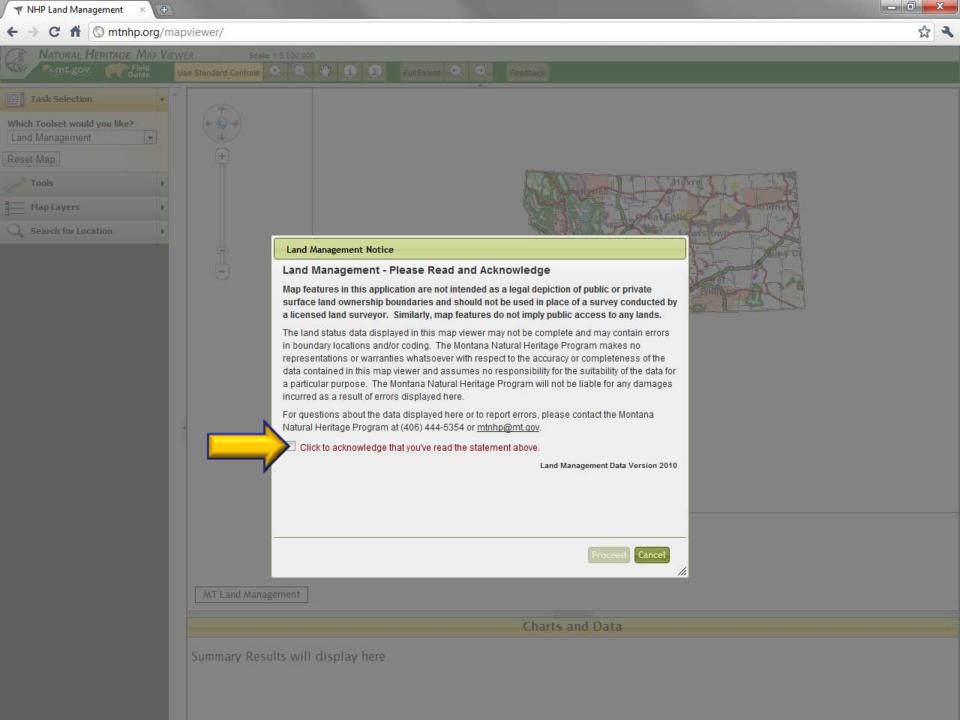


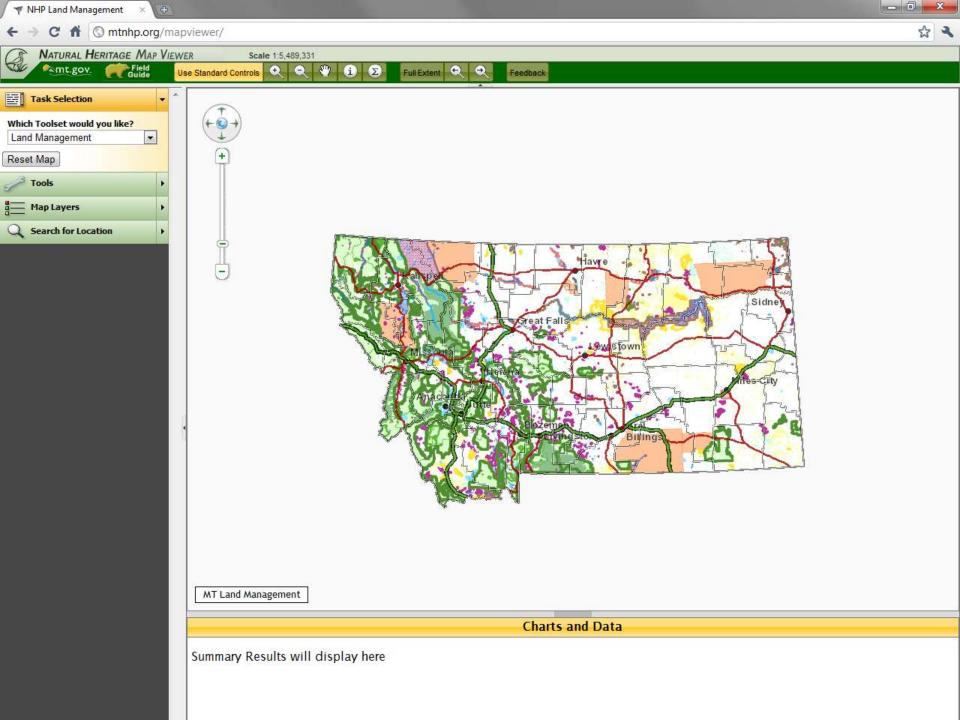


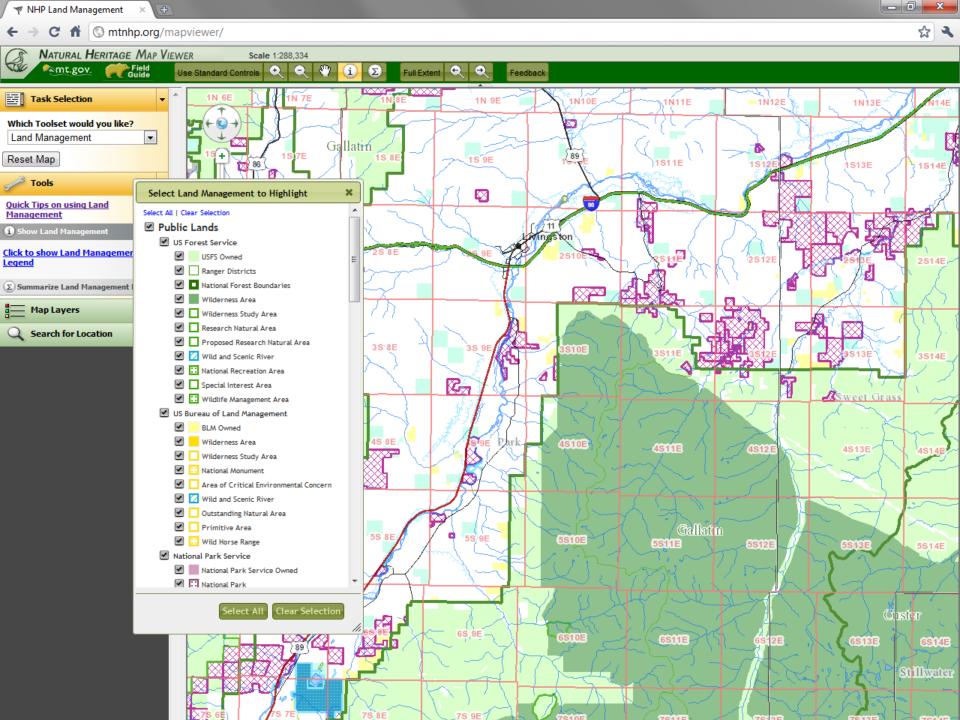
© Jim Steinberg

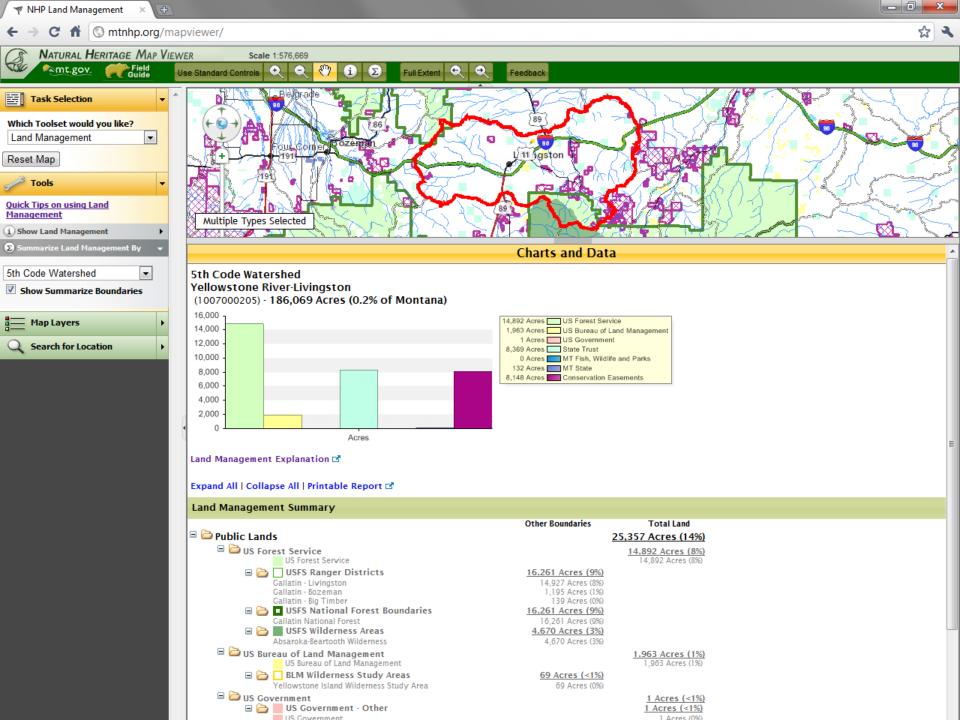
## Natural Heritage MapViewer Land Management Tools

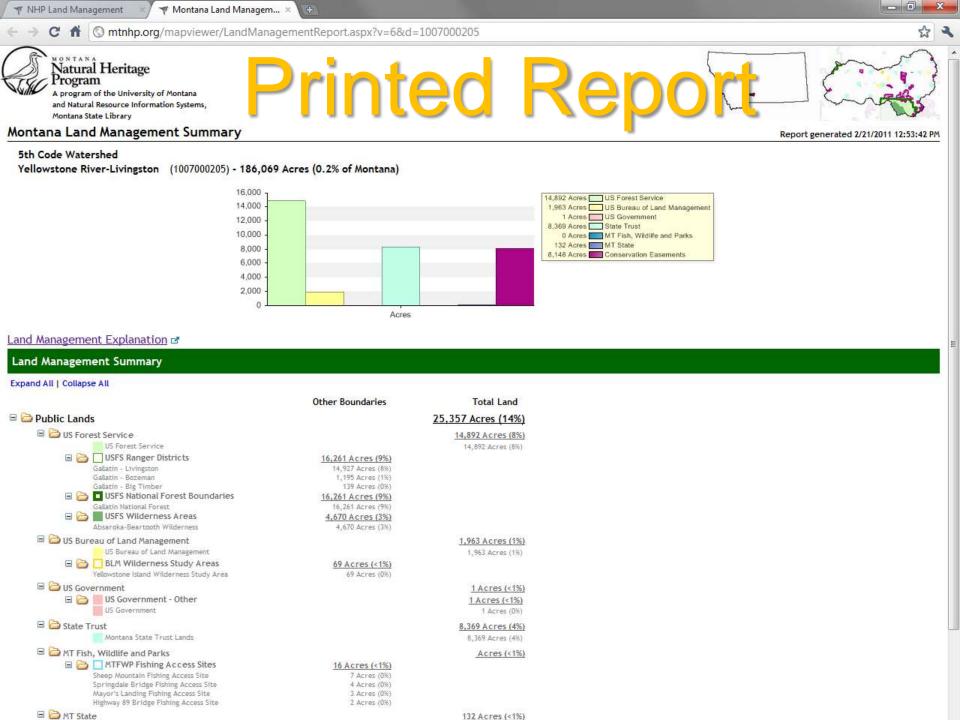












### **Displaying Land Management Information**

Open the Task Selection slider in the left sidebar



Open the Tools slider

Select Show Land Management

(use the link Click to Show Land Management Legend to open the legend if it's not already showing)



You will see that your current map tool has switched to the Identify Map Items tool:



The Legend will be displayed



- Click on the check boxes ☐ to the left of a legend item to turn that item on or off on the map.
   The legend is a hierarchical tree, so clicking on a parent will also turn on all of the sub-categories.
- . To display all Land Management categories, you can click on Select All. To clear all items, click on Clear Selection.







© Jim Steinberg